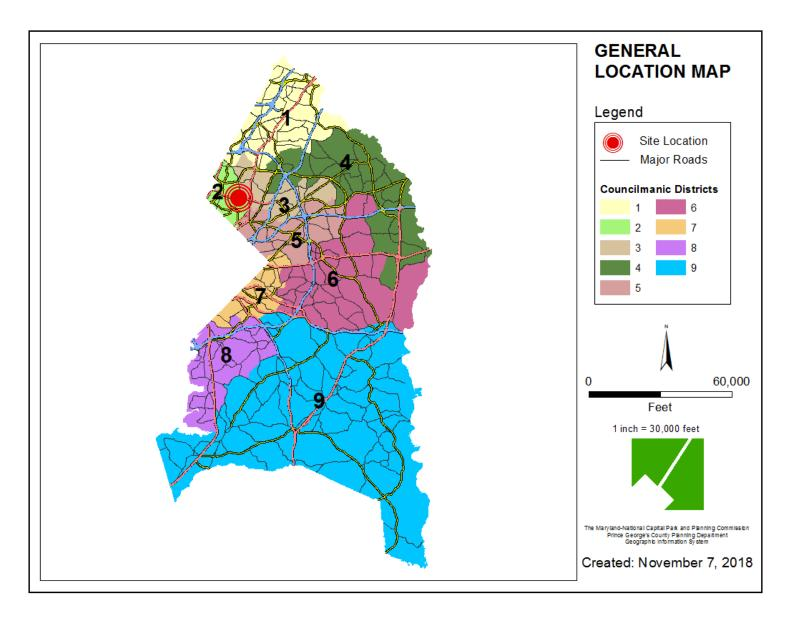
ITEM:

CASE:4-18013

NSR PROPERTIES, LLC

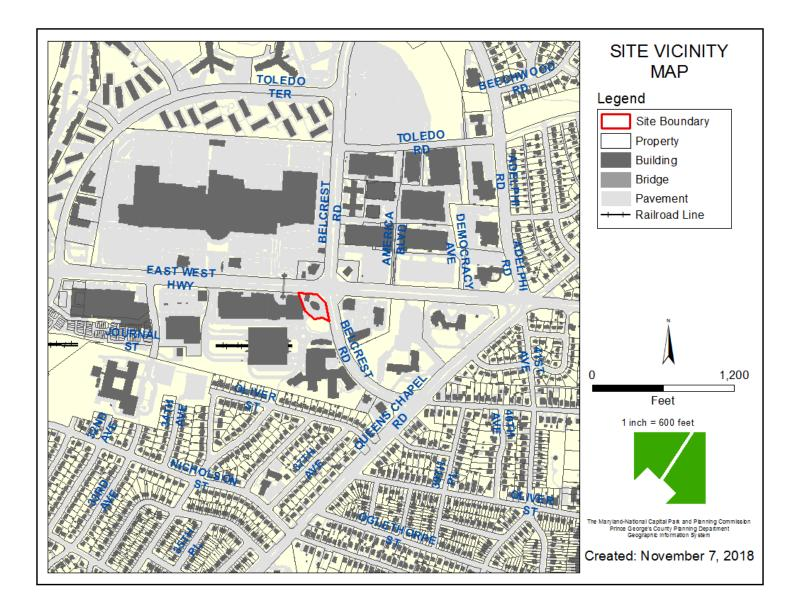


GENERAL LOCATION MAP



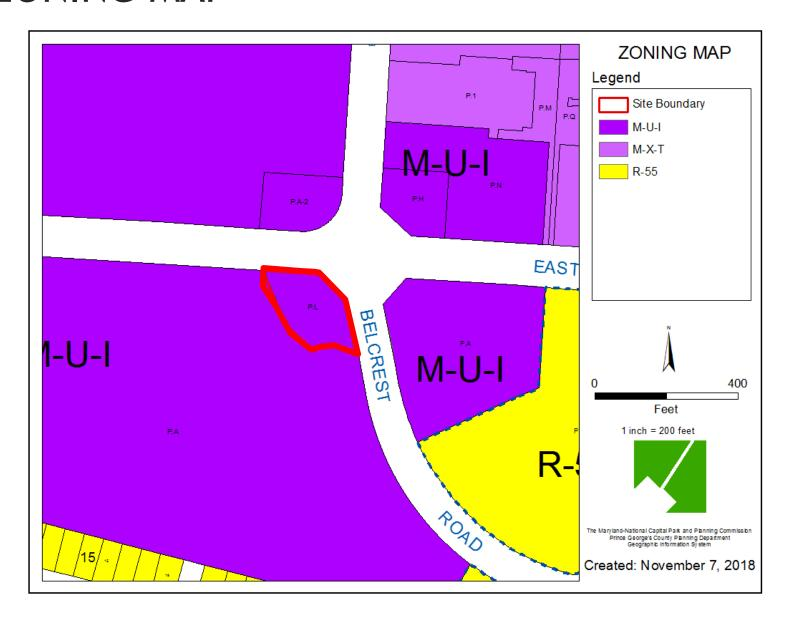


SITE VICINITY



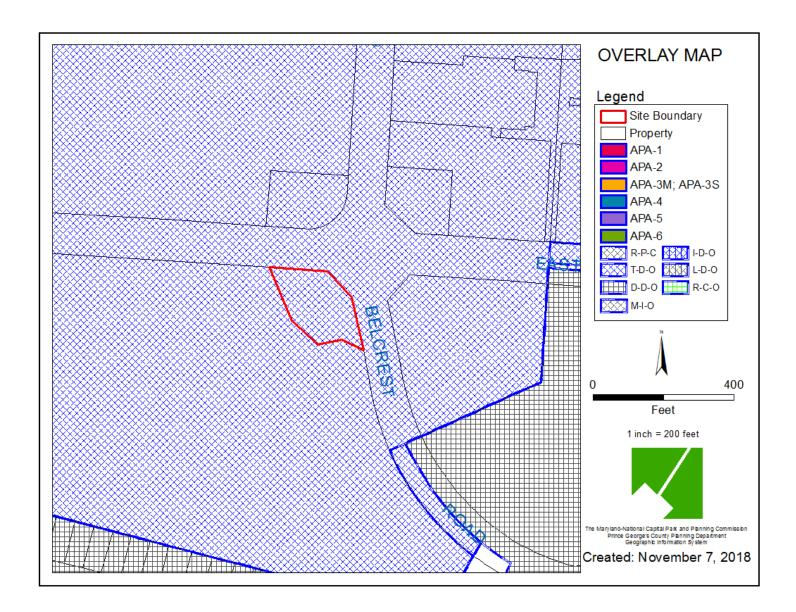


ZONING MAP



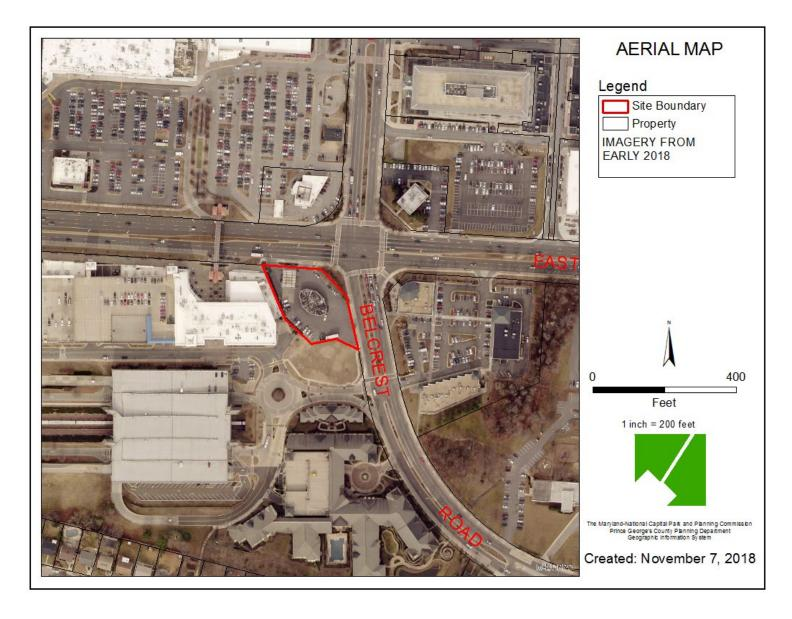


OVERLAY MAP



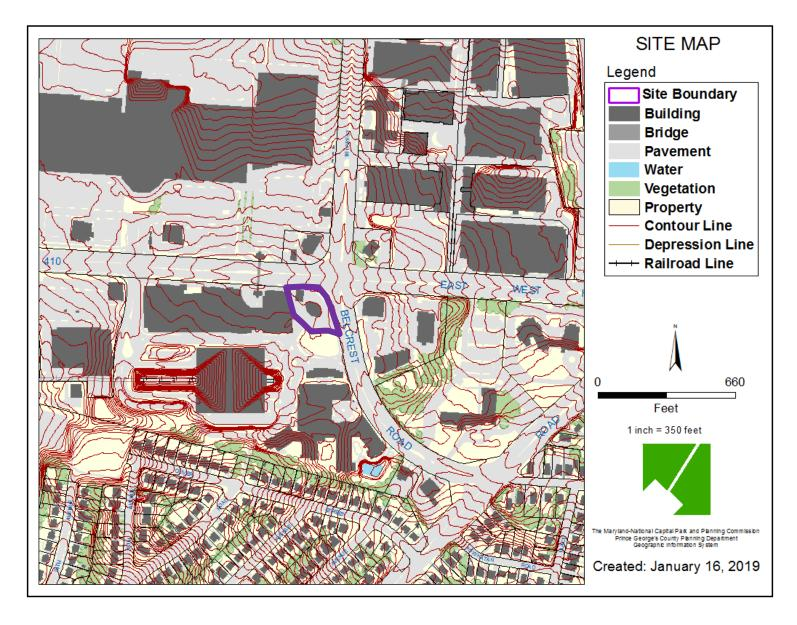


AERIAL MAP



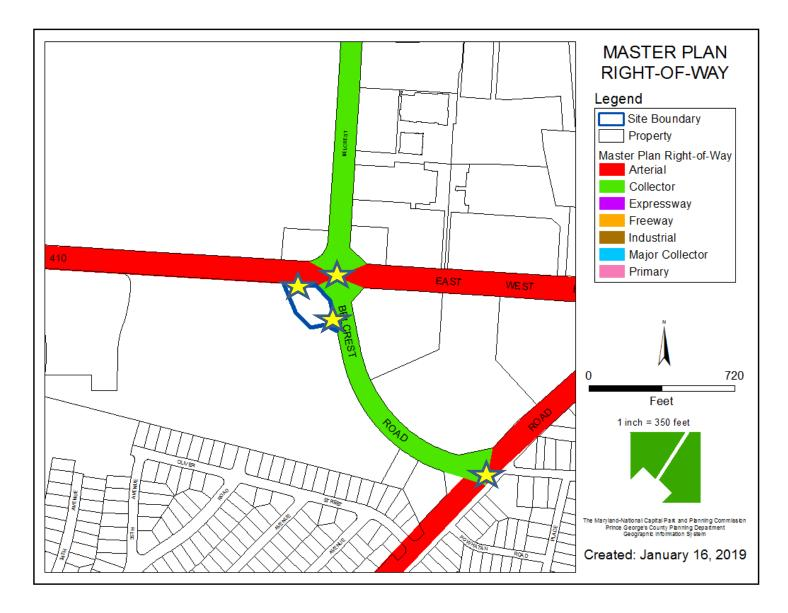


SITE MAP





MASTER PLAN RIGHT-OF-WAY MAP (PICK ONE WITHOUT TOLEDO RD TO THE NORTH)



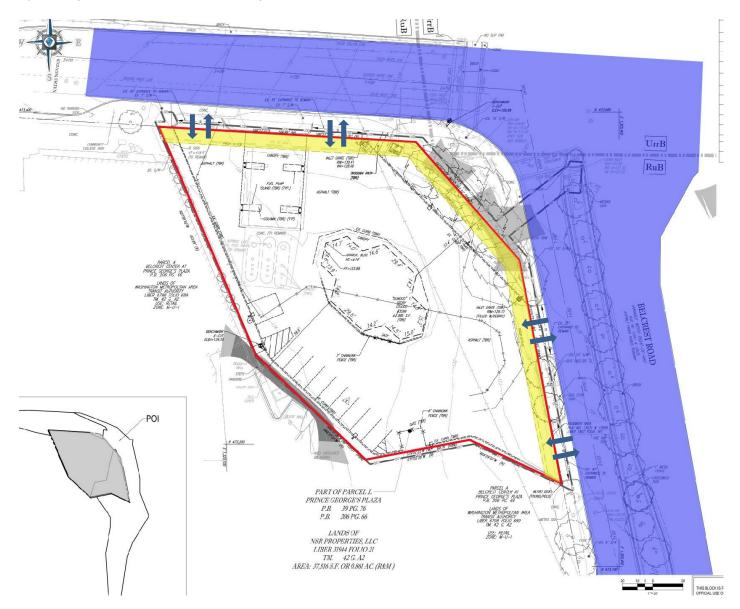


BIRD'S-EYE VIEW WITH APPROXIMATE SITE BOUNDARY OUTLINED





PRELIMINARY PLAN





BPIS EXHIBIT

