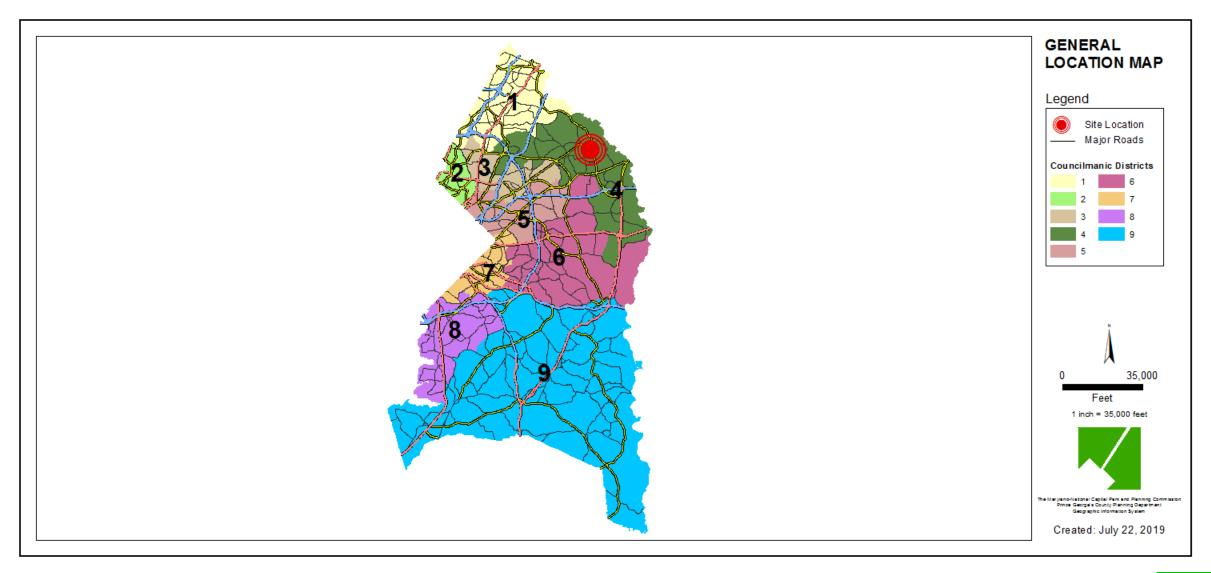
ITEM: 7

CASE: 4-19003

### **PECAN RIDGE**

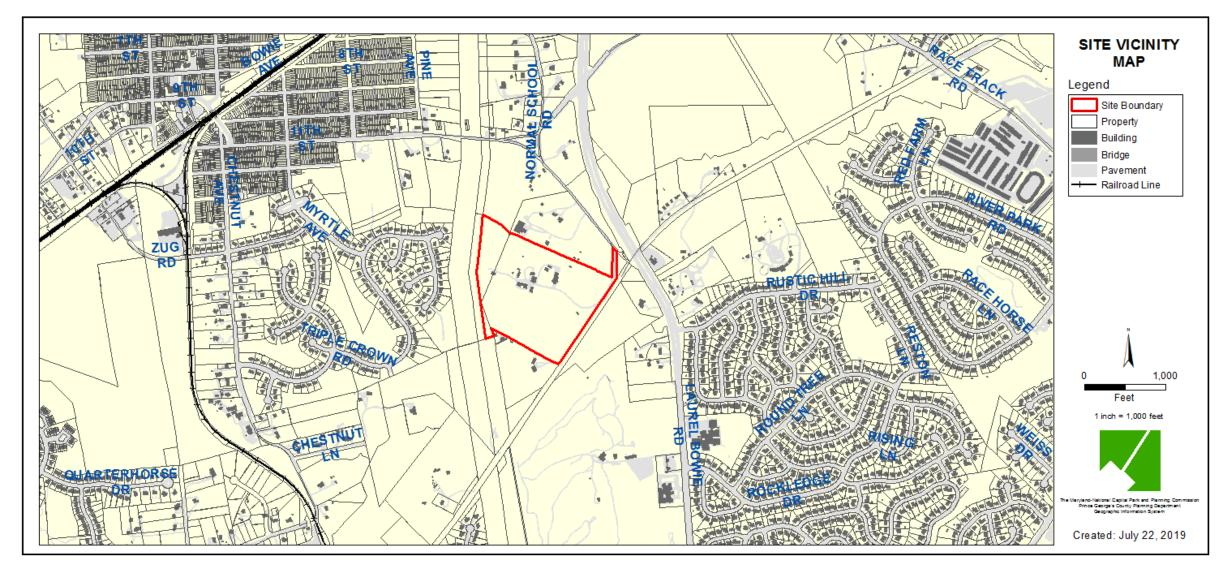


## **GENERAL LOCATION MAP**



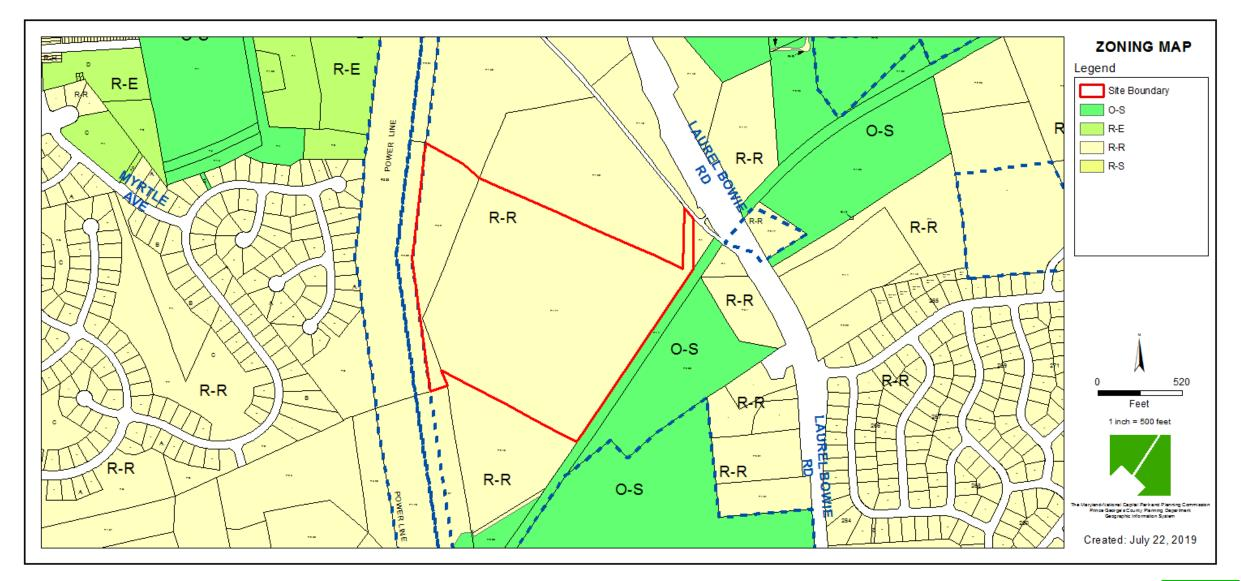


## SITE VICINITY





## **ZONING MAP**



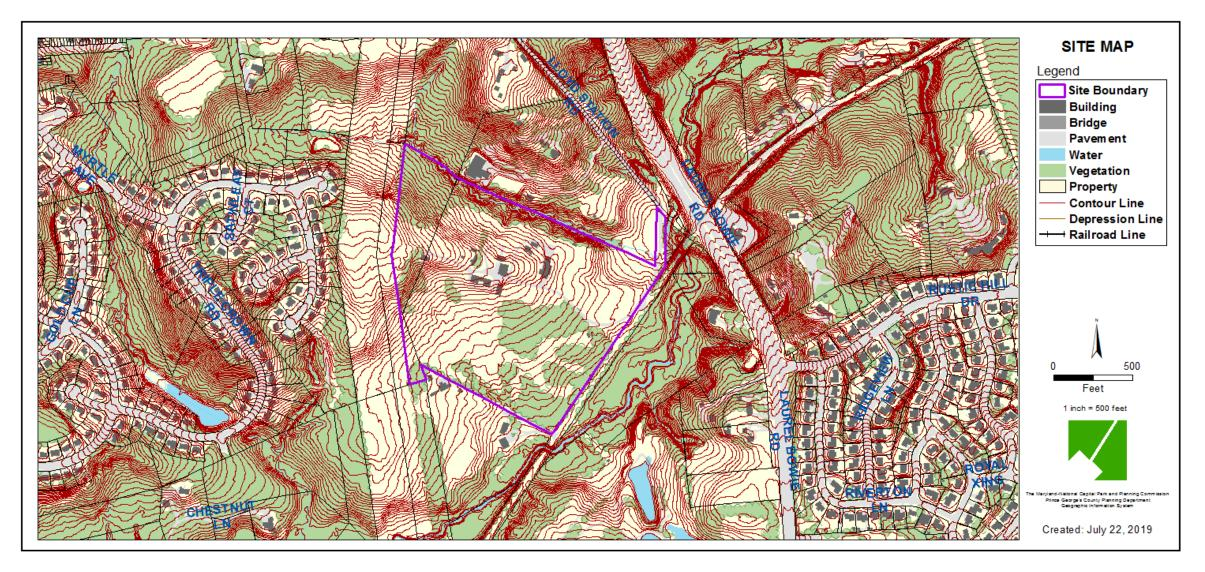


## **AERIAL MAP**



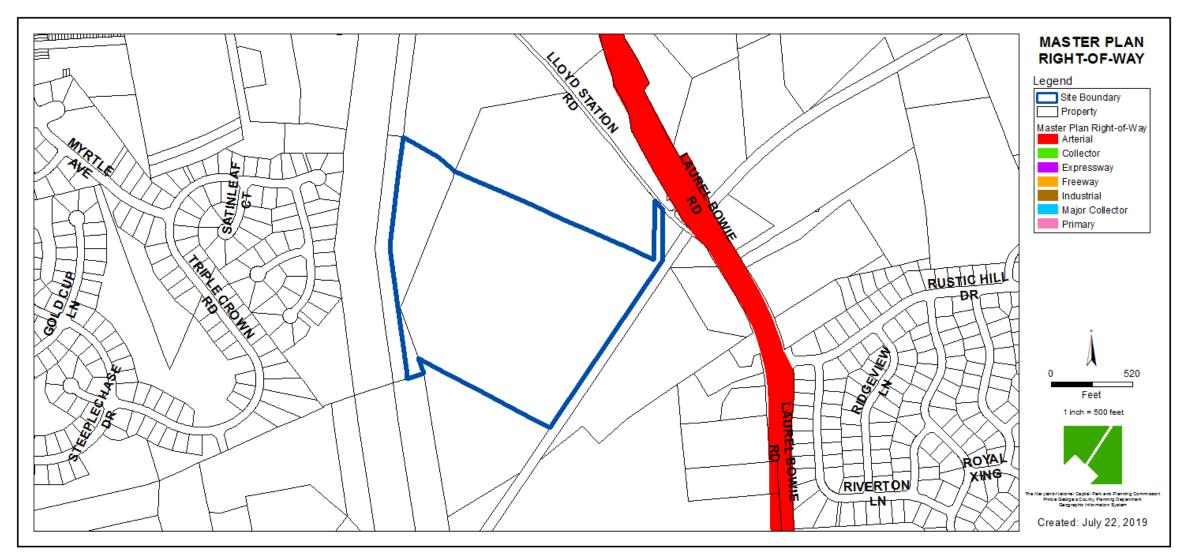


## SITE MAP



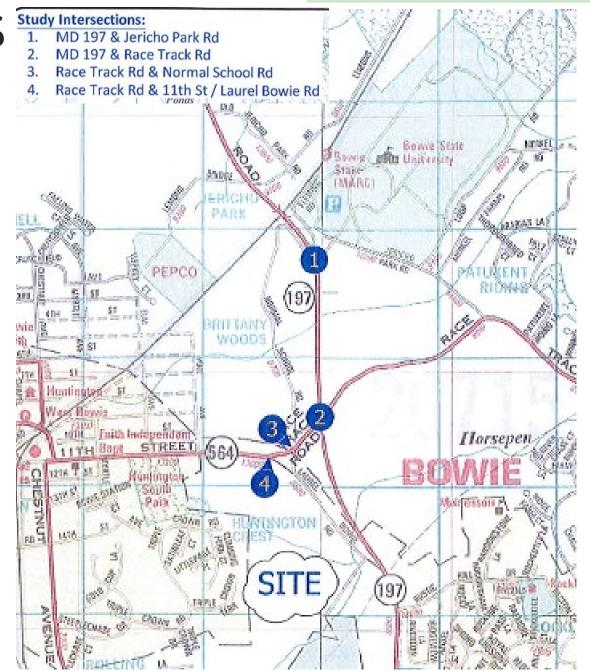


### MASTER PLAN RIGHT-OF-WAY MAP





# **CRITICAL INTERSECTIONS**

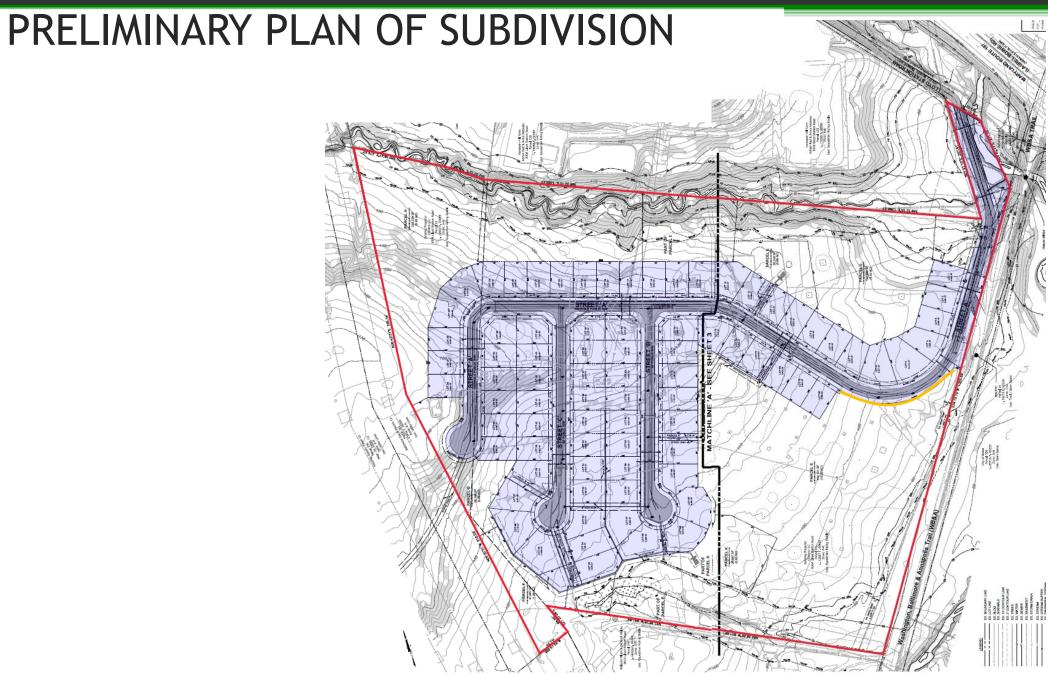




#### BIRD'S-EYE VIEW WITH APPROXIMATE SITE BOUNDARY OUTLINED









## TYPE 1 TREE CONSERVATION PLAN





## PMA IMPACT EXHIBIT

