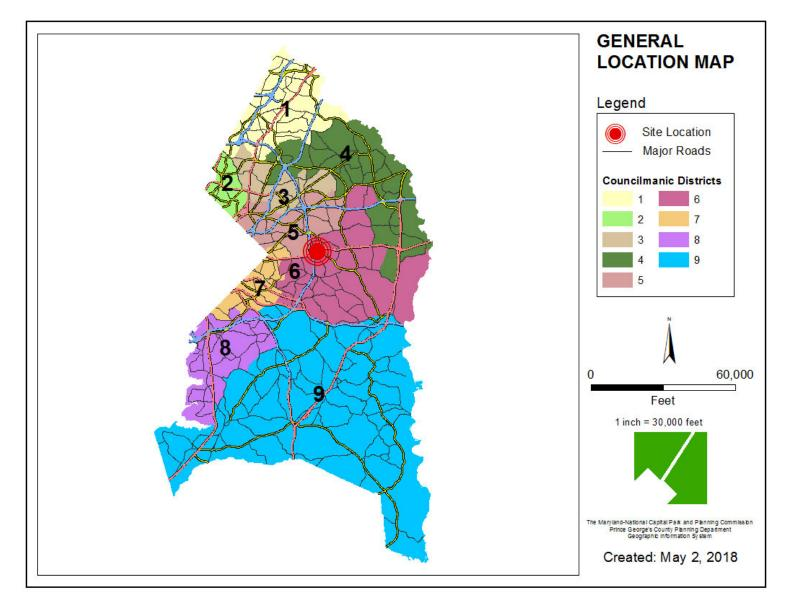
ITEM: 10 CASE: DSP-14008-03

THE CRESCENTS AT LARGO TOWN CENTER, PARCEL 1



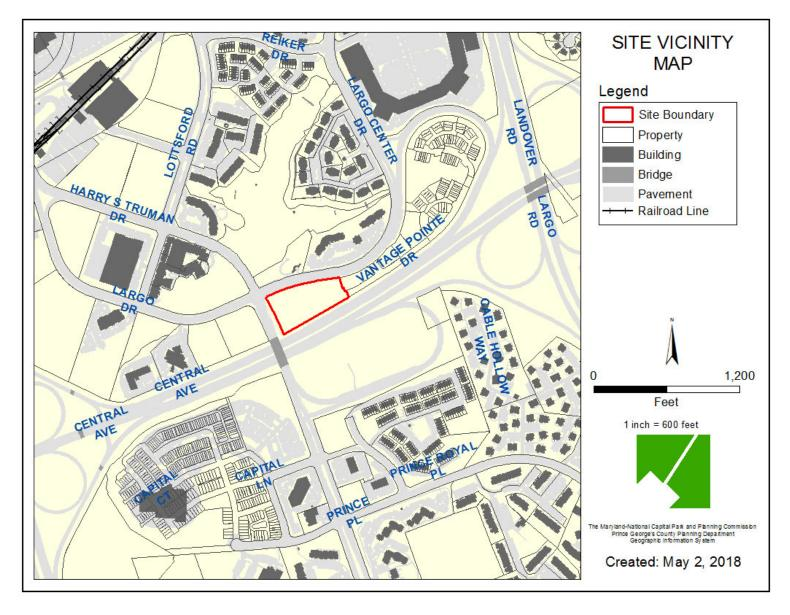
THE PRINCE GEORGE'S COUNTY PLANNING DEPARTMENT

GENERAL LOCATION MAP



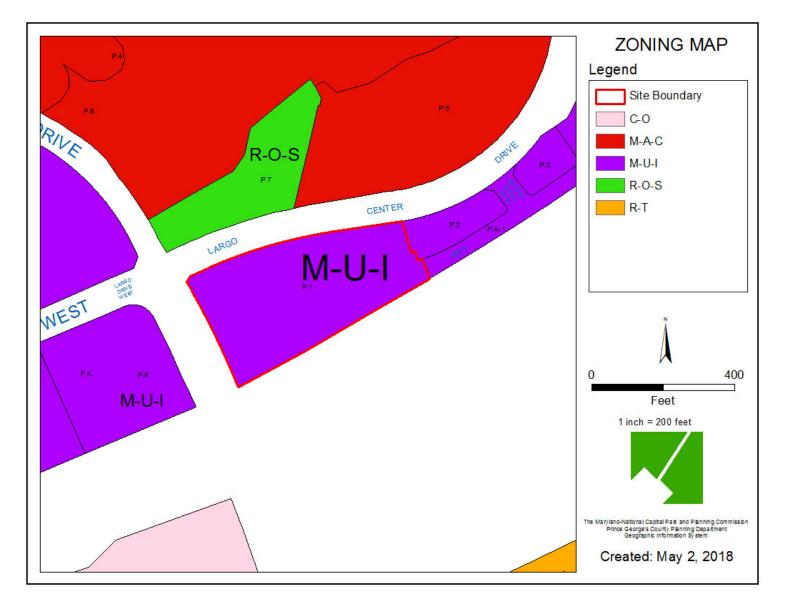


SITE VICINITY





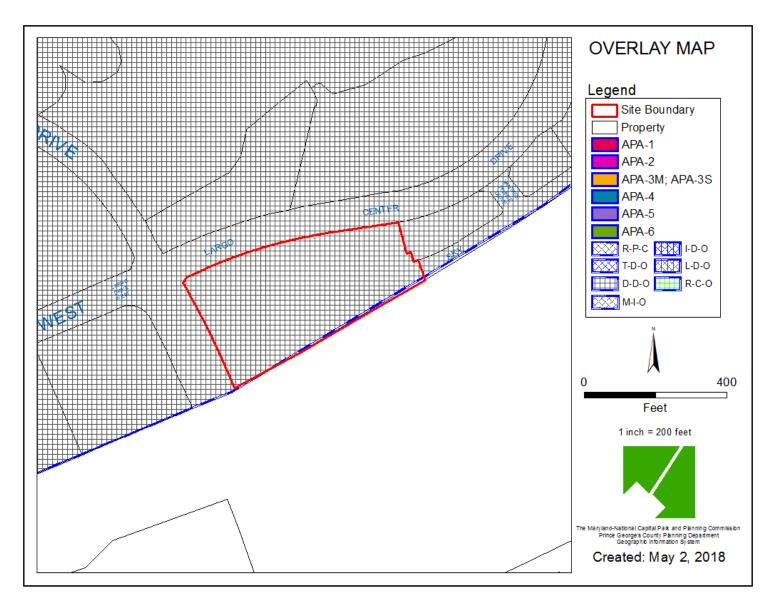
ZONING MAP





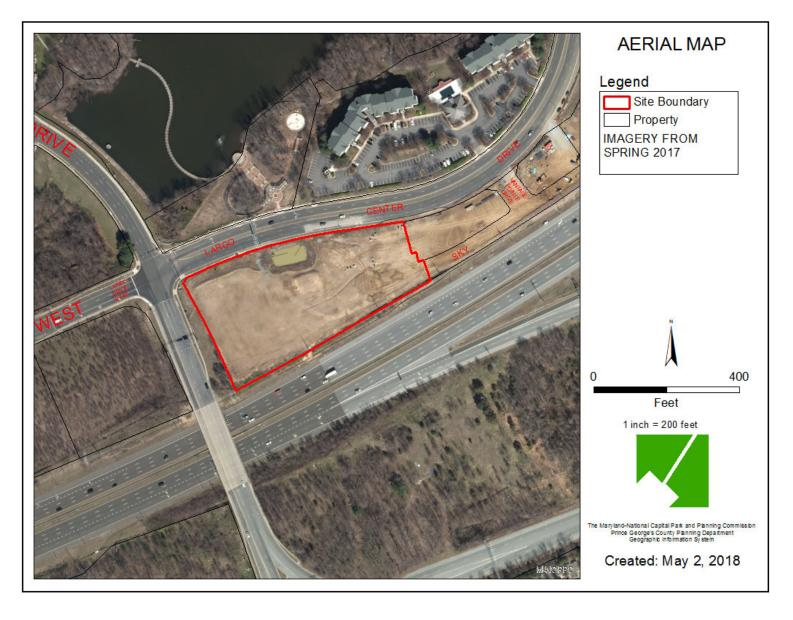
Slide 4 of 12 11/29/2018

OVERLAY MAP



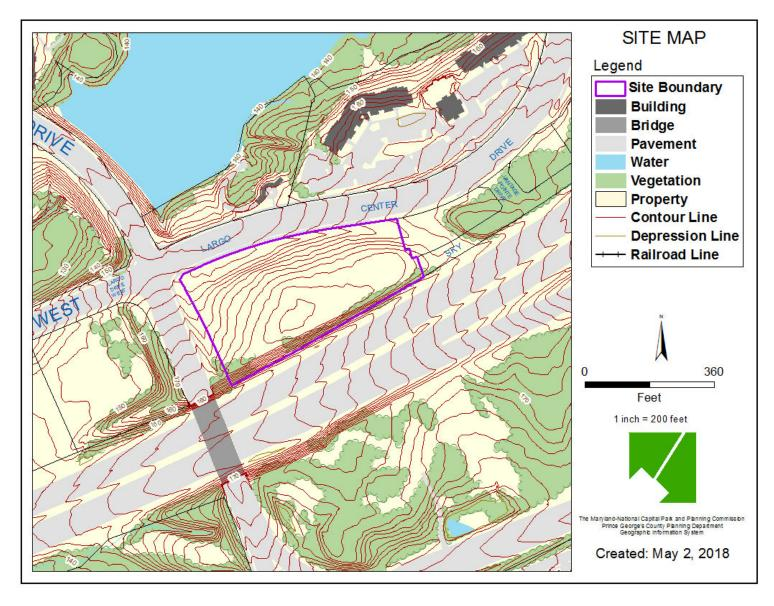


AERIAL MAP





SITE MAP





MASTER PLAN RIGHT-OF-WAY MAP





BIRD'S-EYE VIEW LOOKING NORTH





Slide 9 of 12

OVERALL DETAILED SITE PLAN







PREVIOUSLY APPROVED MULTIFAMILY PHASE





BUILDING A - PREVIOUSLY APPROVED

