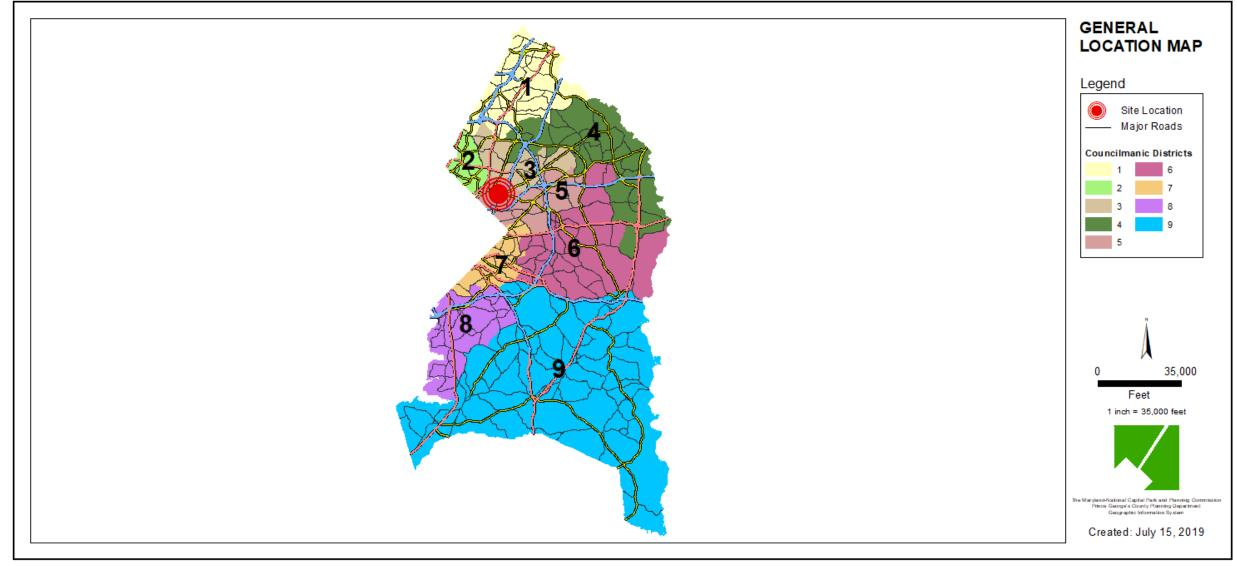
ITEM: 8 CASE: V-18007

QUINCY MANOR



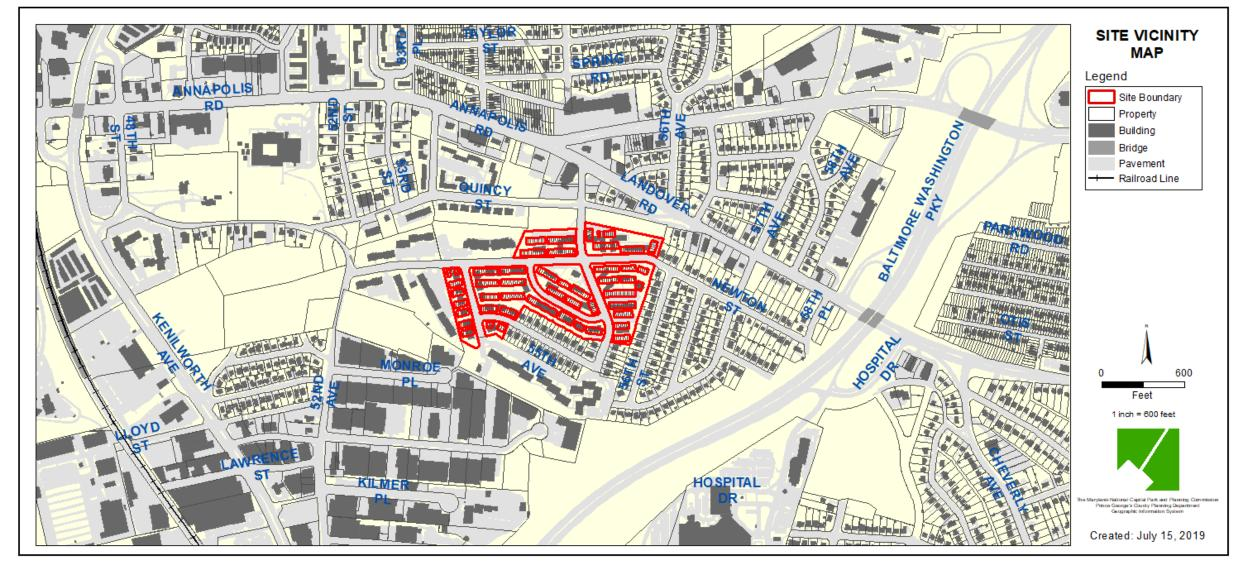
THE PRINCE GEORGE'S COUNTY PLANNING DEPARTMENT

GENERAL LOCATION MAP



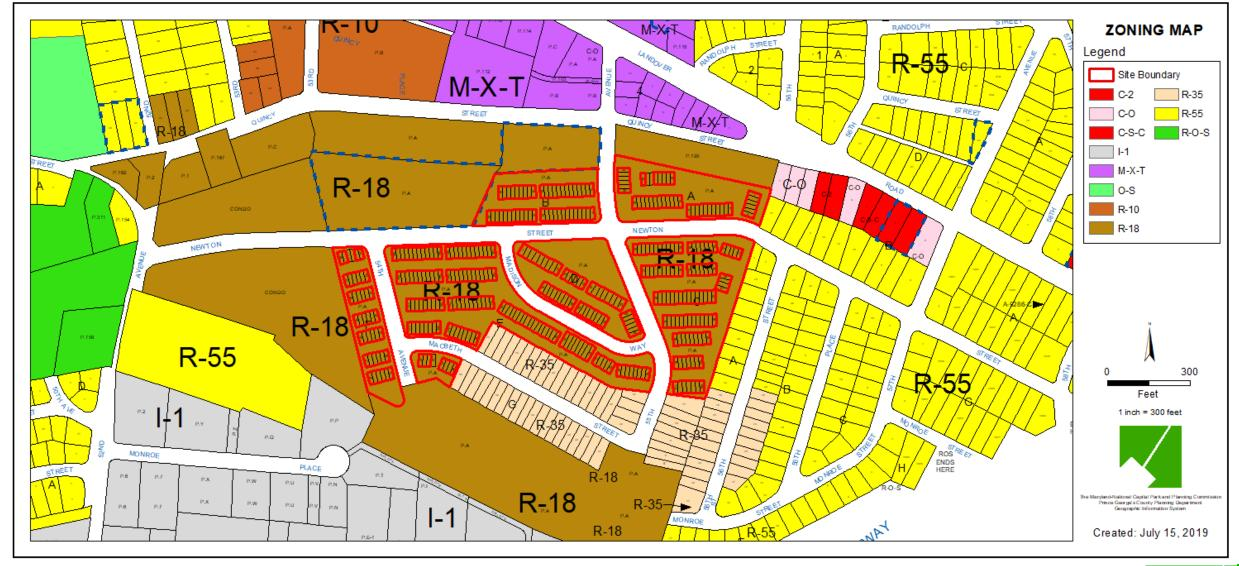


SITE VICINITY



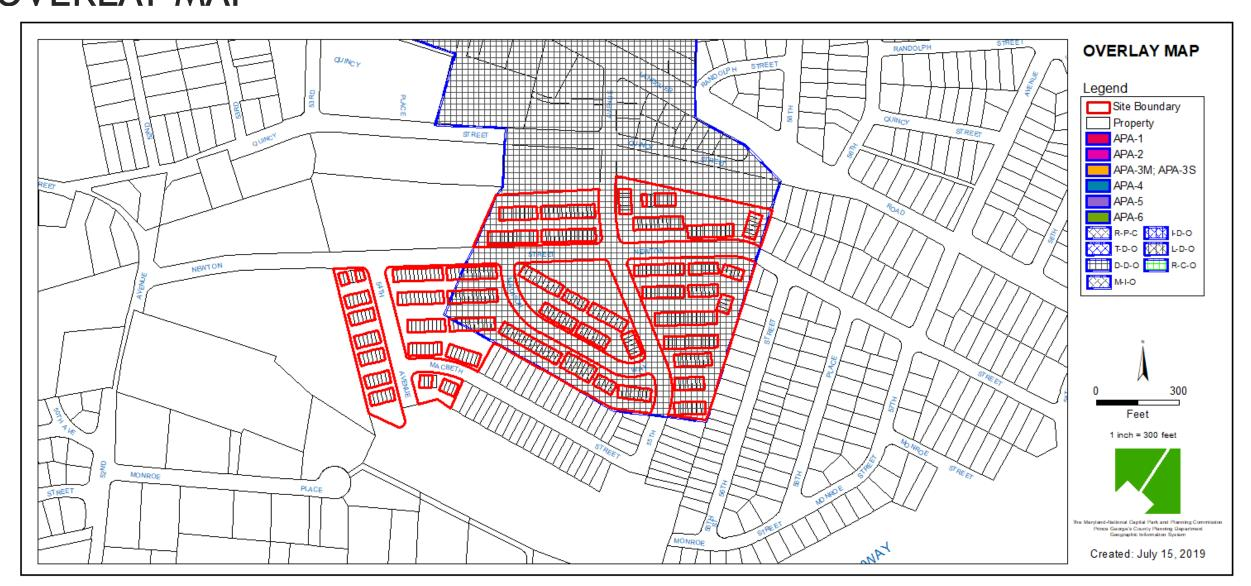


ZONING MAP



THE DEVELOPMENT REVIEW DIVISION

OVERLAY MAP





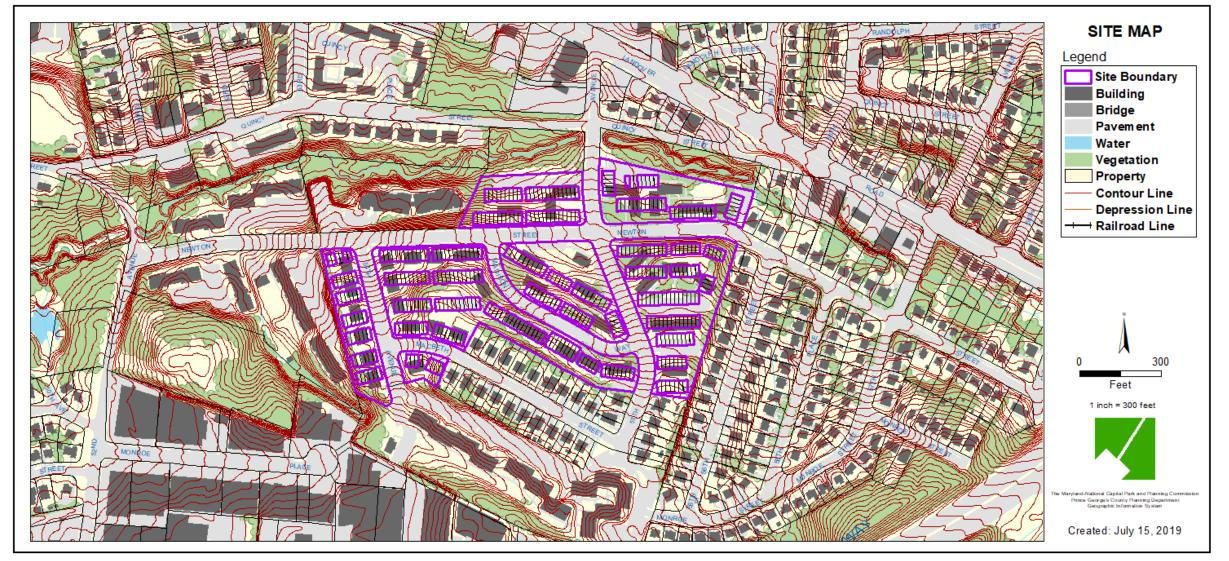
AERIAL MAP





SITE MAP

Case # V-18007





09/26/19

MASTER PLAN RIGHT-OF-WAY MAP





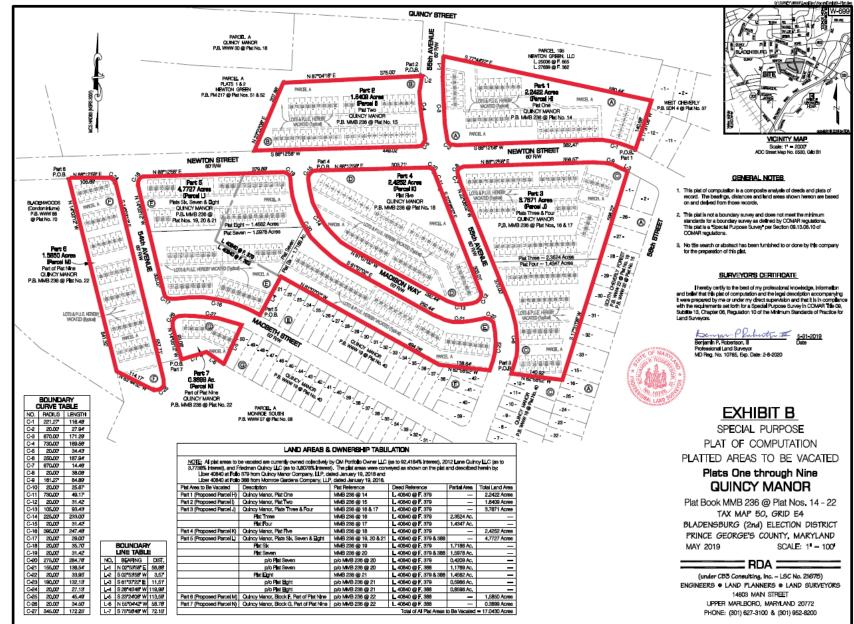
09/26/19

DRD

THE

DEVELOPMENT REVIEW

AREAS TO BE VACATED



09/26/19